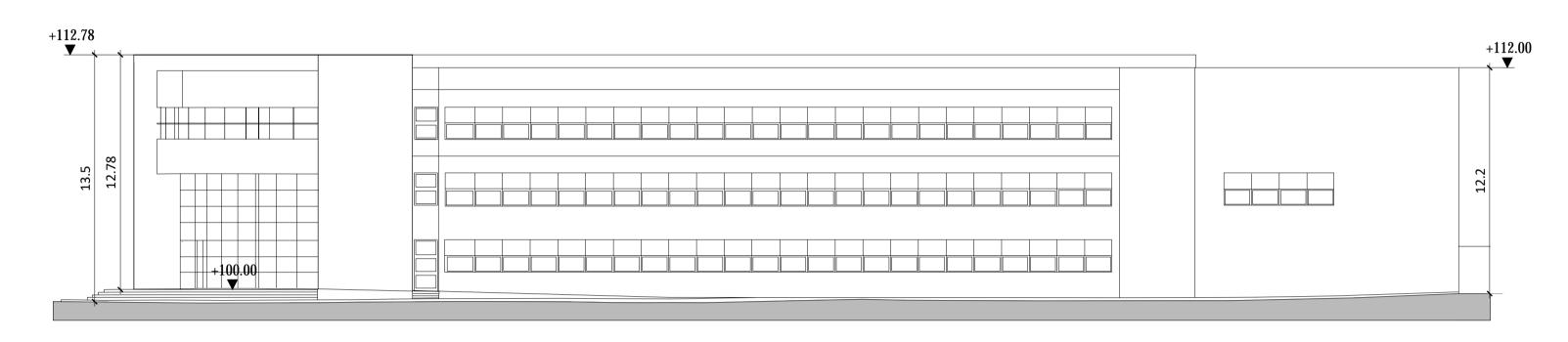
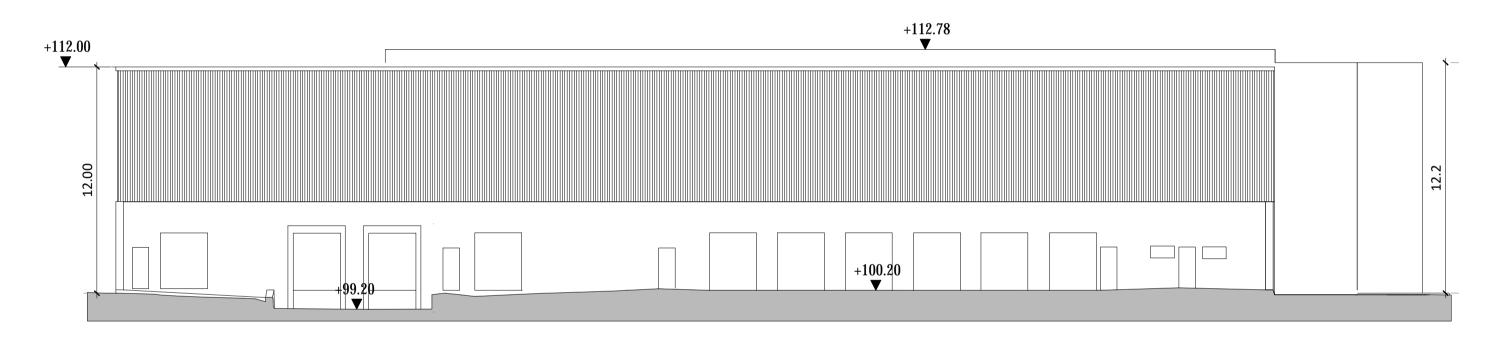


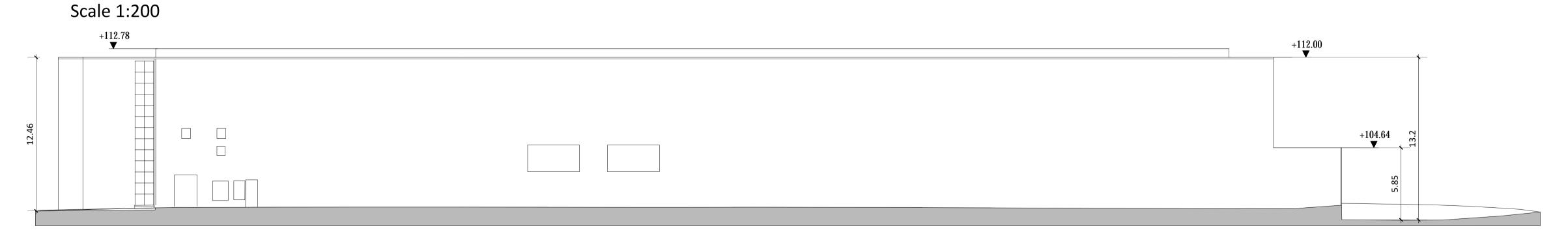
# BUILDING 03 - SOUTH ELEVATION Scale 1:200



# BUILDING 03 - EAST ELEVATION Scale 1:200



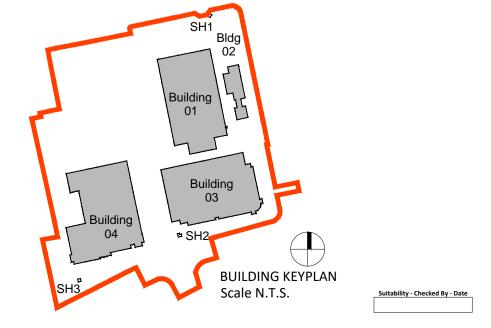
### BUILDING 03 - WEST ELEVATION



### BUILDING 03 - NORTH ELEVATION Scale 1:200

#### **Demolitions - Existing Site Elevations**

All levels (in meters) are related to malin head levelling datum. All dimensions in millimetres. figured dimensions only are to be taken from this drawing. All work to be carried out in accordance with the current building regulations. All dimensions to be checked on site before work is carried out. All consultants are to be notified of any discrepancies.



Revision Description		ate	Rev. No.	Issued by
PLANNING	16-	11-18		DM

approved use in accordance with BS1192(2007) + A2(2016), Table 5; Standard Codes for Suitability of Models and Documents.

If 'Information Approval Check' is empty, this information has been shared at SO - WIP.

by	o mahony pike				1722	Scale @ A1:	1:200
	- Triditionly place			Project Lead:	DM	Date Printed:	12.06.18
	architecture   urban design email: info@omahonypike.com	<b>Dublin</b> The Chapel	<b>Cork</b> 26 South Mall	Drawn By:	DM	Current Rev.:	-
	tel: +353 1 202 7400	Mount St. Anne's	Cork City	Model No.:	1722-OMP-DW-	-00-DR-A-XX-2	20903

Project: Belgard Gardens
Location: Tallaght, Dublin
Client: Atlas GP Ltd.

Drawing Title: Demolitions - Existing Site Elevations - Building 03 (Belgard House)

Drawing No.: 1722-OMP-DW-00-DR-A-XX-20903